
GEOGRAPHY IN ACTION Summer 1 - 2021

Year 1

Topic - Our School



We have looked at aerial views. We imagined that we were a bird flying over our classroom and talked about what we would be able to see. The children then worked in small teams and used different equipment to create a representation of our classroom.




We have been looking at maps of our local area. We spotted some symbols on the maps and worked with our partner to match them up to their meaning. Then we looked at some of our addresses on Google Maps and decided whether we were near or far away from school.

Year 2
Topic - Continents and Oceans











Year 3
Topic - Cities, Counties and Regions







We found out that the UK is made up of 4 countries; England, Northern Ireland, Scotland and Wales. We then used the atlases to research the location of all the UK cities.

Year 4

Topic - Europe




As part of our Europe topic, we looked at Import, Export and Trade between countries.


The children had to work together to make sure that they had enough products and goods for all of their citizens and to make sure that they had enough food, footwear, technology, medicine (including the vaccine for the Coronavirus!)

They found out that some countries have trade deals, that some can easily grow certain kinds of products (France can grow grapes, Ireland can grow potatoes) etc due to the climate of the countries.

We also learned that for the UK, the vast majority of things that we export are services such as banking and even teaching!

Well done to all of you, there were some good trades made today which increased the European economic activity.





Year 5

Topic - South America



Year 6

